Annex 8: Implementation of the Ban on Charcoal

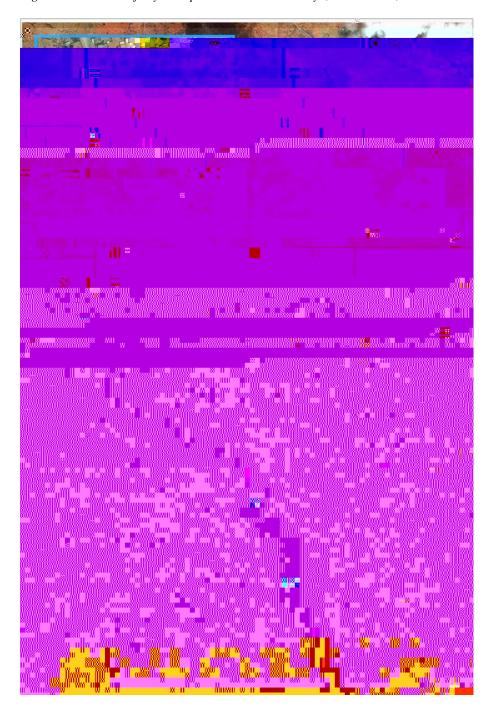
A. Charcoal production areas, transportation routes and export sites

84/95 20-11488

C. Charcoal Stockpile Analysis


Satellite Analysis: Kismayo

Figure 6: Overview of key stockpile locations in Kismayo, Lower Juba, Somalia.



88/95 20-11488


Figure 7: Summary analysis of changes in volume of charcoal stockpiles in Kismayo, Lower Juba, from March 2018 to August 2020. The analysis found that the volume of charcoal did not significantly change from late 2019.



20-11488 **89/95**

Satellite Analysis: Buur Gaabo and Barawe

Figure 12: Summary analysis of changes in volume of charcoal at stockpiles in Barawe, (historical charcoal export site) and Buur Gaabo, from April 2018 to July/August 2020. The analysis found that the volume of charcoal did not significantly change during 2020.



92/95 20-11488